

Jubilee Street Fair

1. Road Closures Area

<u>Equipment</u>

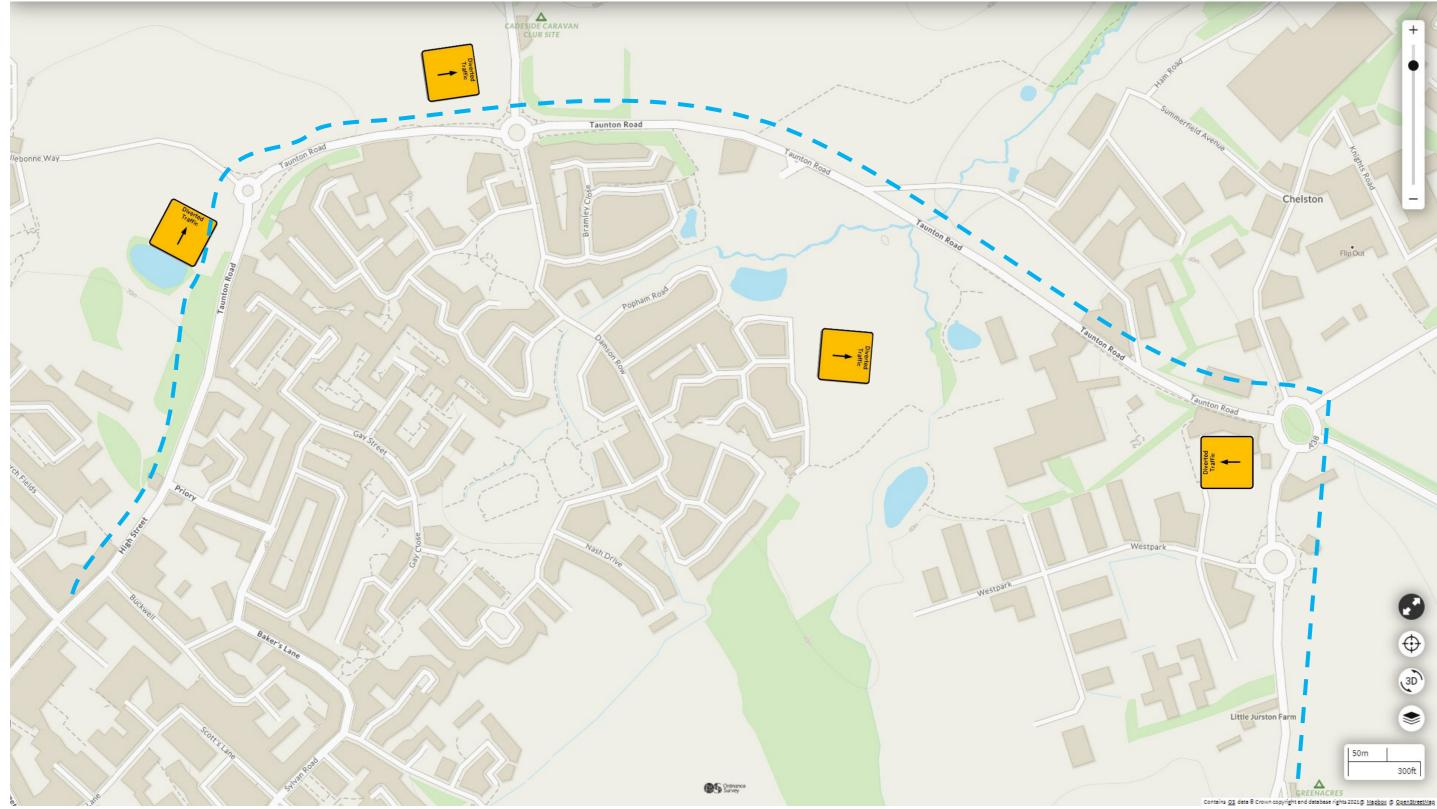
Ch8 Barrier Road Closed L x 2 Ch8 Barrier Road Closed R x 2 Diversion L x 1 Diversion R x 2 Diversion Ends x 3 Ch8 Barrier x 4

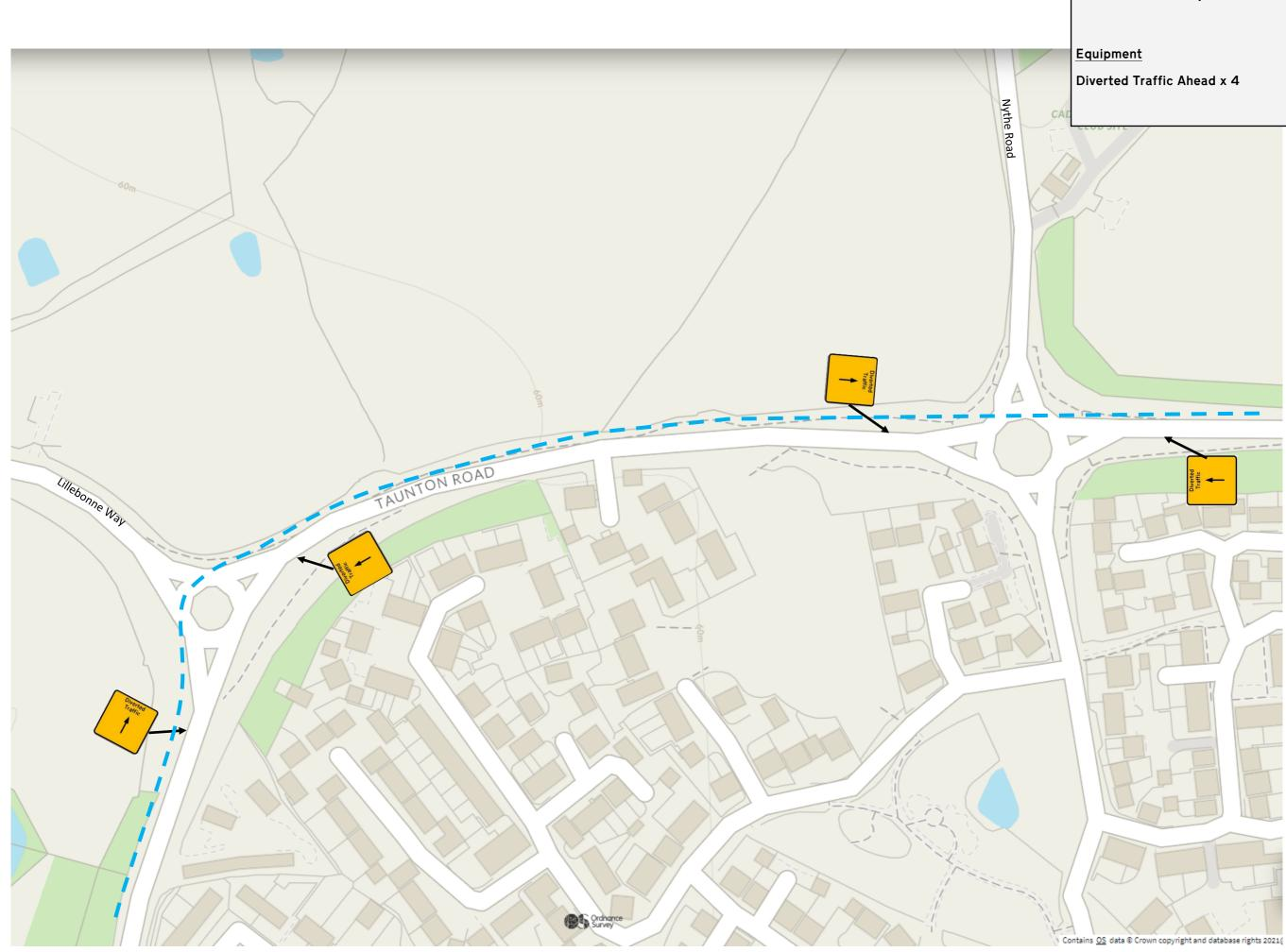
Masts

Leisure

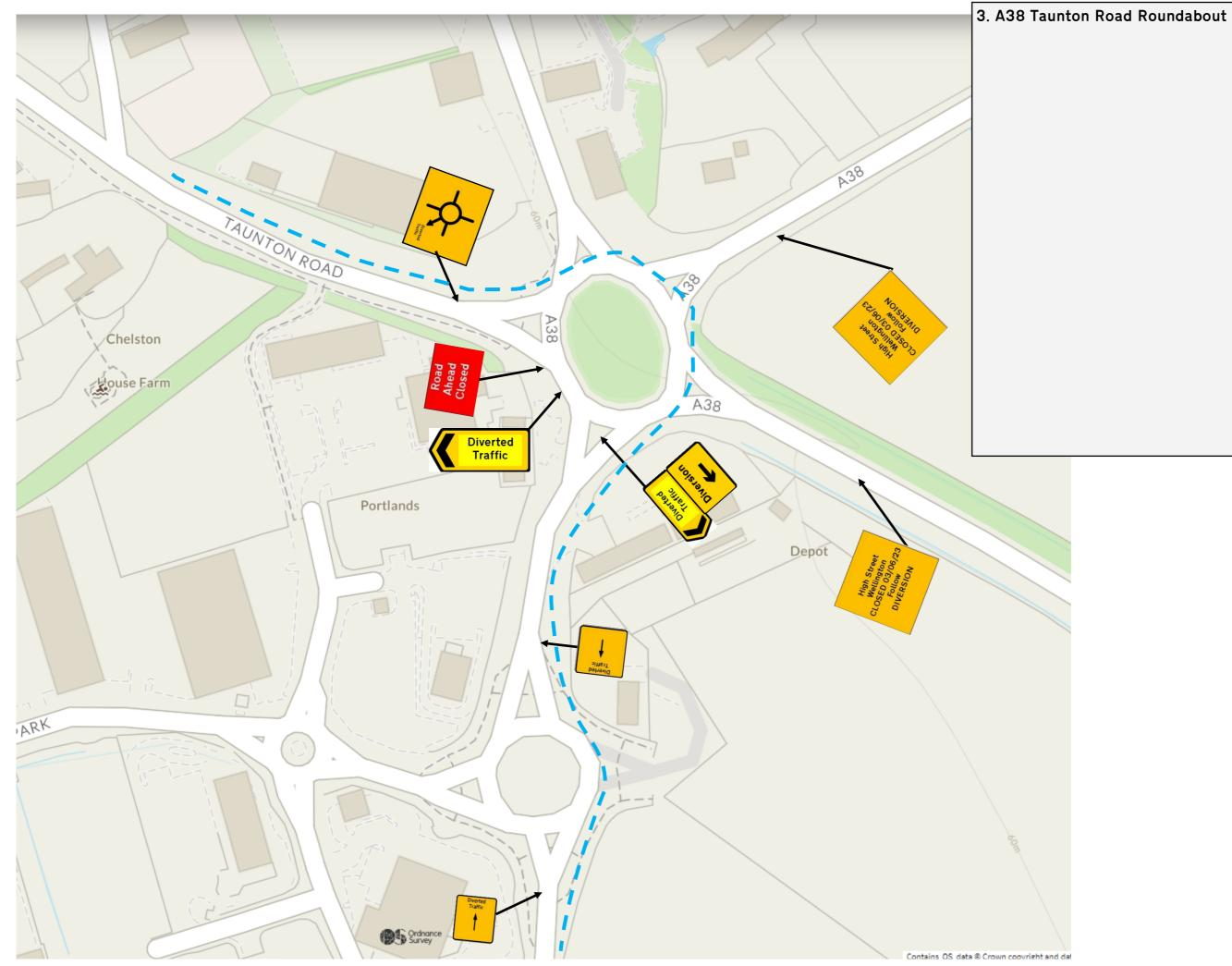
Centre

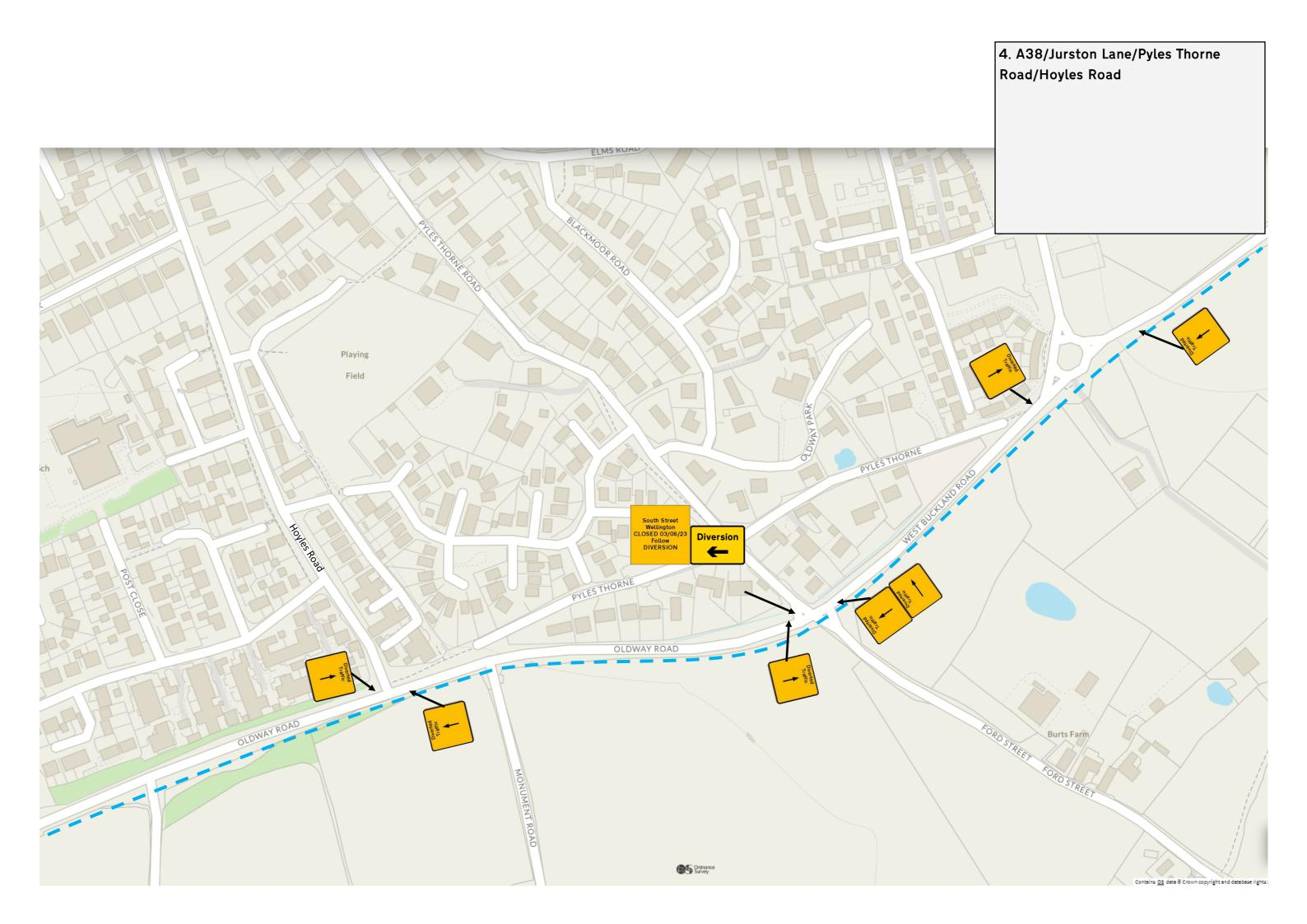
ADD





2. Taunton Road/Lillebonne Way/Nythe Road



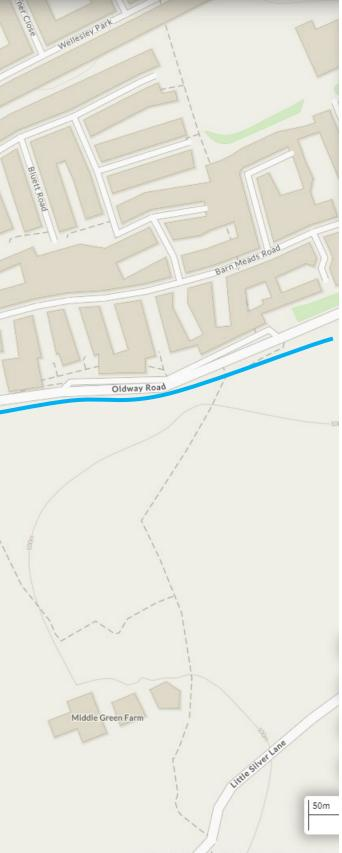


5. A38/ Swains Lane/Foxdown Hill/Popes Lane

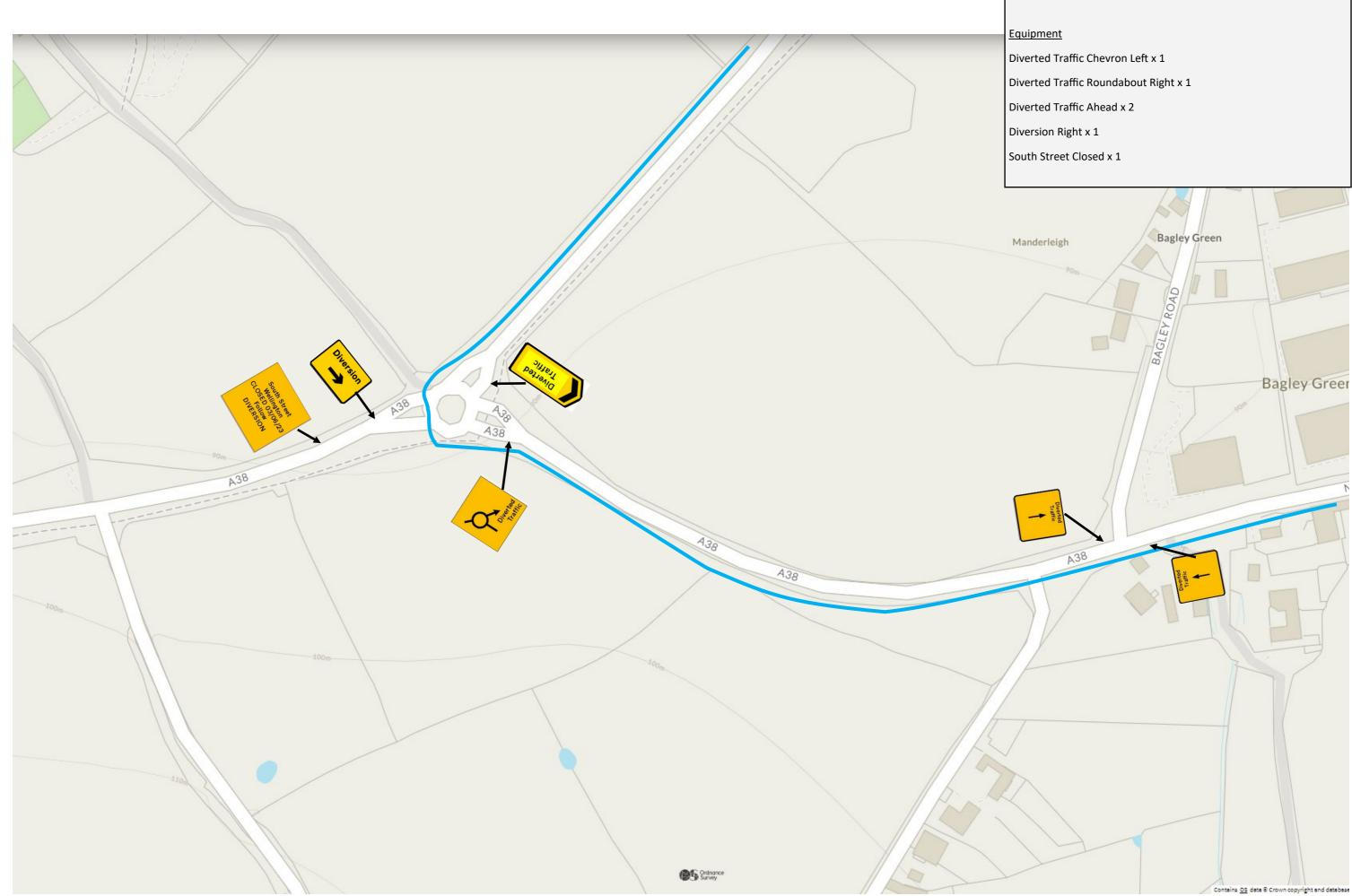
<u>Equipment</u>

menstadt Driv Oldway Road Nowers Farm Stallards Mews Ordnance Survey

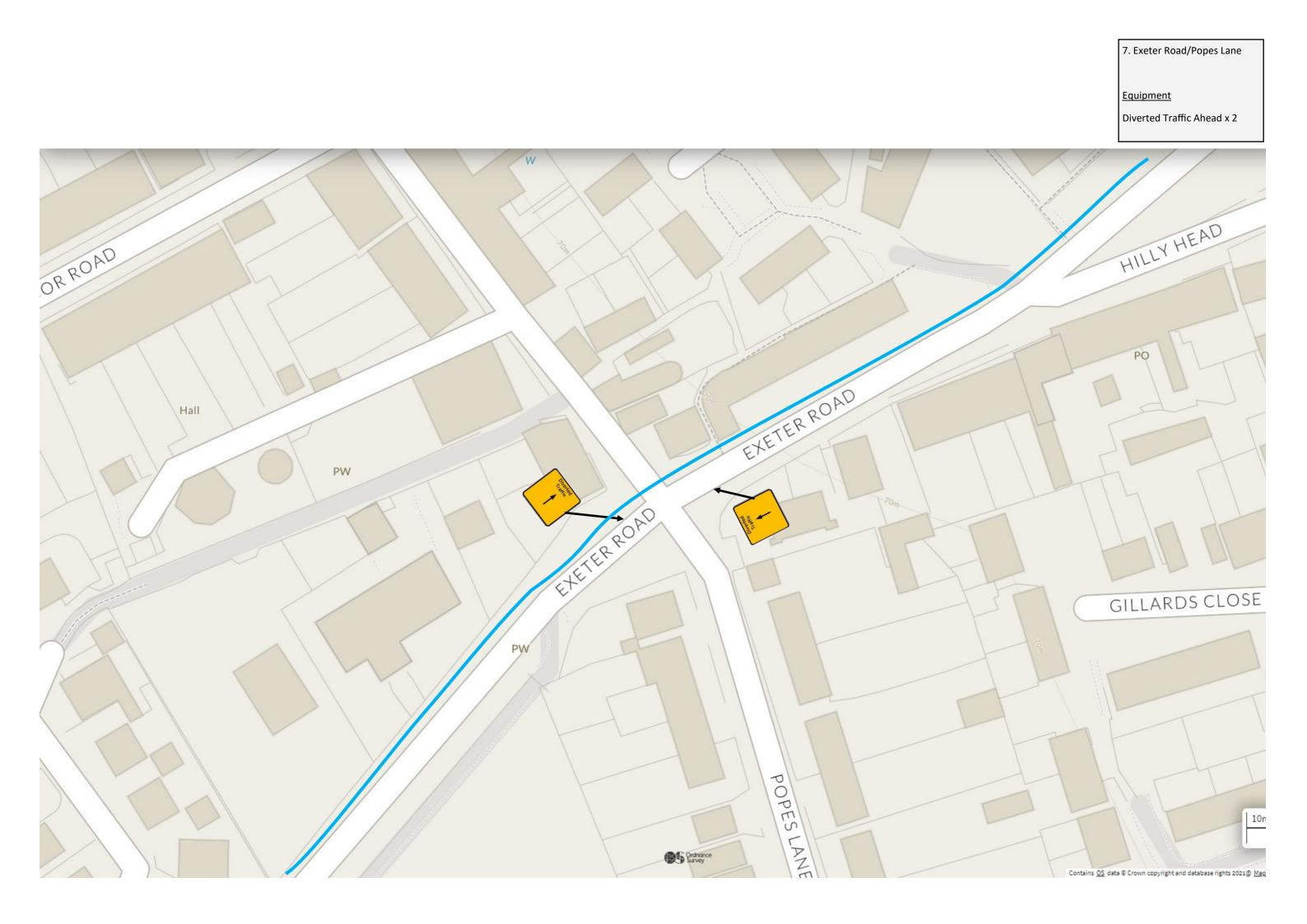
Diverted Traffic Ahead x 4

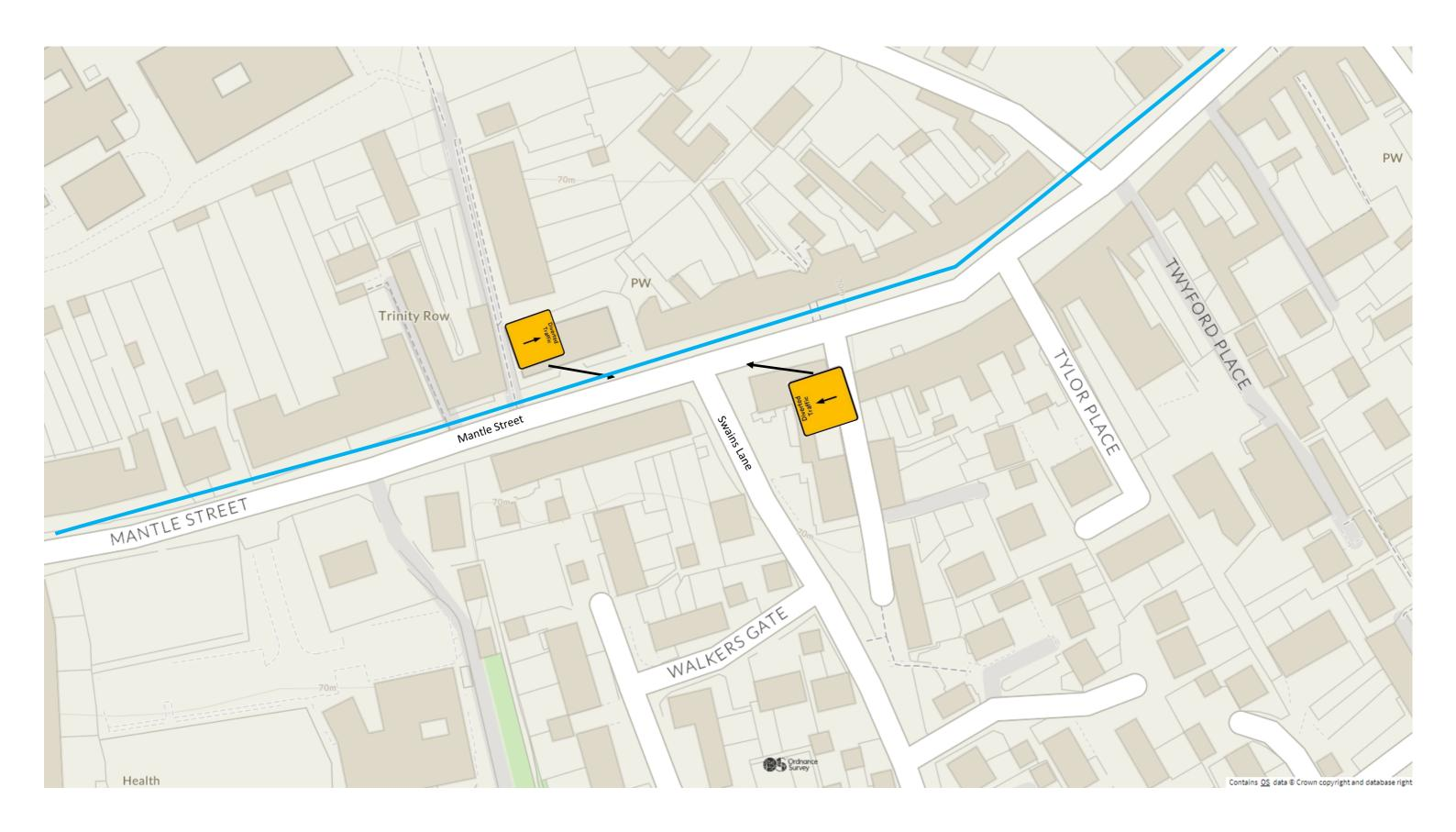


Contains OS data @ Crown copyright and database rights 2021@ Mapbox @





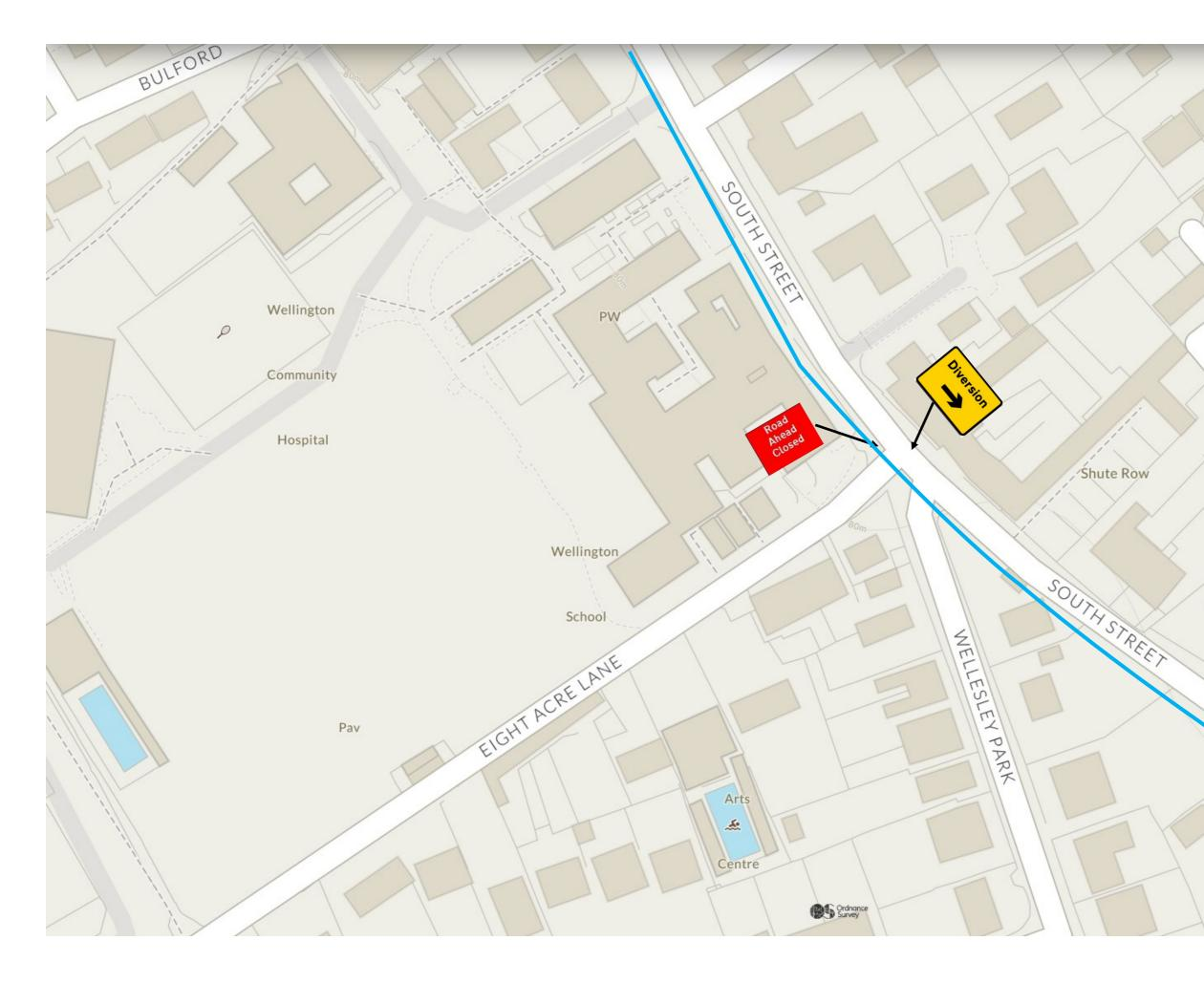




8. Mantle Street/Swains Lane

<u>Equipment</u>

Diverted Traffic Ahead x 2



9. South Street/Wellesley Park

BIRCHROAD

<u>Equipment</u>

Road Ahead Closed x 1

Diversion Right x 1

Contains OS data © Crown copyright and databa